ShowMe Weather

SUBSCRIBE TO "SHOWME WEATHER"

ShowMe Gold Sponsors



тор

Tornado Watch Issued for Stoddard County, Missouri

FEBRUARY 24TH 2018 BY DEE LOFLIN

Tornado Watch Issued for Stoddard County, Missouri

Stoddard County, Missouri - The National Weather Service in Paducah, Kentucky has issued a Tornado Watch until 9 p.m. for Stoddard County, Missouri.

THE NATIONAL WEATHER SERVICE HAS ISSUED TORNADO WATCH 5 IN EFFECT UNTIL 9 PM CST THIS EVENING FOR THE FOLLOWING AREAS IN **ILLINOIS THIS WATCH INCLUDES 9 COUNTIES IN SOUTHERN ILLINOIS** ALEXANDER GALLATIN HARDIN JOHNSON MASSAC POPE PULASKI SALINE UNION IN KENTUCKY THIS WATCH INCLUDES 22 COUNTIES IN WESTERN KENTUCKY BALLARD CALDWELL CALLOWAY CARLISLE CHRISTIAN CRITTENDEN DAVIESS FULTON GRAVES HENDERSON HICKMAN HOPKINS LIVINGSTON LYON MARSHALL MCCRACKEN MCLEAN MUHLENBERG TODD TRIGG UNION WEBSTER IN MISSOURI THIS WATCH INCLUDES 10 COUNTIES IN SOUTHEAST MISSOURI BOLLINGER BUTLER CAPE GIRARDEAU CARTER MISSISSIPPI NEW MADRID RIPLEY SCOTT STODDARD WAYNE THIS INCLUDES THE CITIES OF BARDWELL, BENTON, BLOOMFIELD, CADIZ, CAIRO, CALHOUN, CAPE GIRARDEAU, CHARLESTON, CLINTON, DIXON, DONIPHAN, EDDYVILLE, ELIZABETHTOWN, ELKTON, GOLCONDA, GREENVILLE, HARRISBURG, HENDERSON, HICKMAN, HOPKINSVILLE, JACKSON, JONESBORO, MADISONVILLE, MARBLE HILL, MARION, MAYFIELD, METROPOLIS, MORGANFIELD, MOUND CITY, MURRAY, NEW MADRID, OWENSBORO, PADUCAH, PIEDMONT, POPLAR BLUFF, PRINCETON, SHAWNEETOWN, SIKESTON, SMITHLAND, VAN BUREN, VIENNA, AND WICKLIFFE.

LAST UPDATED ON FEBRUARY 24TH 2018 BY DEE LOFLIN

https://showmetimes.com/Blogpost/v9so/Tornado-Watch-Issued-for-Stoddard-County-Missouri

Go to post

More from ShowMe Times:

тор

Flood Warning Issued for Stoddard County

FEBRUARY 24TH 2018 BY DEE LOFLIN

Flood Warning Issued for Stoddard County

Stoddard County, The National Weather Service in Paducah, Kentucky has issued a Flash Flood Warning for Stoddard County, Missouri.

FLASH FLOOD WARNING FROM 3:30PM CST SAT UNTIL 8:30PM CST SAT THE NATIONAL WEATHER SERVICE IN PADUCAH HAS ISSUED A * FLASH FLOOD WARNING FOR

... BOLLINGER COUNTY IN SOUTHEASTERN MISSOURI... CARTER COUNTY IN SOUTHEASTERN MISSOURI... RIPLEY COUNTY IN SOUTHEASTERN MISSOURI... WAYNE COUNTY IN SOUTHEASTERN MISSOURI... STODDARD COUNTY IN SOUTHEASTERN MISSOURI... BUTLER COUNTY IN SOUTHEASTERN MISSOURI...

* UNTIL 830 PM CST * AT 323 PM CST, SOME FLOODING OF ROADS AND LOW-LYING AREAS WAS ALREADY OCCURRING IN THE WARNED AREA. RAINFALL AMOUNTS OF CLOSE TO 5 INCHES HAVE FALLEN OVER THE PAST FOUR DAYS OR SO.


THUNDERSTORMS WITH WIDESPREAD HEAVY RAIN WILL CONTINUE TO MOVE EAST ACROSS THE WARNED AREA THROUGH EARLY THIS EVENING. FLASH FLOODING IS EXPECTED TO BEGIN SHORTLY. ADDITIONAL RAINFALL AMOUNTS OF 1 TO 3 INCHES ARE LIKELY IN THE WARNED AREA OVER THE NEXT FEW HOURS.

THIS HEAVY RAIN WILL FALL ON SATURATED GROUND, CAUSING WATER LEVELS TO RISE VERY QUICKLY.

THIS IS A POTENTIALLY LIFE-THREATENING SITUATION. PRECAUTIONARY/PREPAREDNESS ACTIONS... TURN AROUND, DON'T DROWN WHEN ENCOUNTERING FLOODED ROADS. MOST FLOOD DEATHS OCCUR IN VEHICLES. IN HILLY TERRAIN THERE ARE HUNDREDS OF LOW WATER CROSSINGS WHICH ARE POTENTIALLY DANGEROUS IN HEAVY RAIN. DO NOT ATTEMPT TO CROSS FLOODED ROADS. FIND AN ALTERNATE ROUTE.

LAST UPDATED ON FEBRUARY 24TH 2018 BY DEE LOFLIN

https://showmetimes.com/Blogpost/v9sm/Flood-Warning-Issued-for-Stoddard-County



More from ShowMe Times:

тор

Flood Watch Issued Through Weekend

FEBRUARY 22ND 2018 BY DEE LOFLIN

Flood Watch Issued Through Weekend

Stoddard County, Missouri - The National Weather Service has issued a Flood Watch through the weekend for Stoddard County, Missouri.

...FLOOD WATCH REMAINS IN EFFECT THROUGH LATE SATURDAY NIGHT

... THE FLOOD WATCH CONTINUES FOR * PORTIONS OF SOUTHERN ILLINOIS, SOUTHWEST INDIANA, WESTERN KENTUCKY, AND SOUTHEAST MISSOURI, INCLUDING THE FOLLOWING AREAS, IN SOUTHERN ILLINOIS, ALEXANDER, EDWARDS, FRANKLIN, GALLATIN, HAMILTON, HARDIN, JACKSON, JEFFERSON, JOHNSON, MASSAC, PERRY IL, POPE, PULASKI, SALINE, UNION, WABASH, WAYNE IL, WHITE, AND WILLIAMSON.

IN SOUTHWEST INDIANA, GIBSON, PIKE, POSEY, SPENCER, VANDERBURGH, AND WARRICK. IN WESTERN KENTUCKY, BALLARD, CALDWELL, CALLOWAY, CARLISLE, CHRISTIAN, CRITTENDEN, DAVIESS, FULTON, GRAVES, HENDERSON, HICKMAN, HOPKINS, LIVINGSTON, LYON, MARSHALL, MCCRACKEN, MCLEAN, MUHLENBERG, TODD, TRIGG, UNION KY, AND WEBSTER. IN SOUTHEAST MISSOURI, BOLLINGER, BUTLER, CAPE GIRARDEAU, CARTER, MISSISSIPPI, NEW MADRID, PERRY MO, RIPLEY, SCOTT, STODDARD, AND WAYNE MO.

* THROUGH LATE SATURDAY NIGHT * MULTIPLE ROUNDS OF RAIN, MODERATE TO HEAVY AT TIMES, WILL INCREASE THE RISK FOR AREAL FLOODING THROUGH THE FIRST HALF OF THE WEEKEND. * THE MAIN FLOODING CONCERN WILL BE ALONG SMALL STREAMS AND CREEKS THAT FEED INTO ALREADY SWOLLEN RIVERS ACROSS THE REGION. ESPECIALLY IN AREAS THAT RECEIVE MULTIPLE ROUNDS OF MODERATE TO HEAVY RAINFALL.

ELSEWHERE, ELEVATED WATER LEVELS IN LOW LYING AND POOR DRAINAGE AREAS MAY LEAD TO STANDING WATER ACROSS SOME ROADS THAT TYPICALLY FLOOD. PRECAUTIONARY/PREPAREDNESS ACTIONS

... A FLOOD WATCH MEANS THERE IS A POTENTIAL FOR FLOODING BASED ON CURRENT FORECASTS. YOU SHOULD MONITOR LATER FORECASTS AND BE ALERT FOR POSSIBLE FLOOD WARNINGS. THOSE LIVING IN AREAS PRONE TO FLOODING SHOULD BE PREPARED TO TAKE ACTION SHOULD FLOODING DEVELOP. &&

More Information

...HEAVY RAINFALL EXPECTED THROUGH SATURDAY NIGHT ACROSS SOUTHEAST MISSOURI, SOUTHERN ILLINOIS, SOUTHWEST INDIANA AND WEST KENTUCKY... .MULTIPLE WEATHER DISTURBANCES WILL MOVE ACROSS THE FOUR STATE REGION THROUGH SATURDAY NIGHT AND BRING REPEATED BOUTS OF RAIN, MODERATE TO HEAVY AT TIMES. AN EVENT TOTAL OF 5 TO 7 INCHES OF RAINFALL IS LIKELY ACROSS THE WATCH AREA THROUGH LATE SATURDAY NIGHT. MUCH OF THE REGION HAS ALREADY RECEIVED AN INCH OR MORE OF RAIN, AND PORTIONS OF SOUTHEAST MISSOURI AND SOUTHERN ILLINOIS HAVE RECEIVED AROUND 2 INCHES. FOR THE MOST PART, THE DRAINAGE SYSTEMS HAVE BEEN ABLE TO HANDLE IT, BUT WITH EACH SUCCESSIVE ROUND OF MODERATE TO HEAVY RAIN, FLOODING ISSUES WILL BECOME MORE LIKELY, CULMINATING WITH A LINE OF SHOWERS AND THUNDERSTORMS ALONG A COLD FRONT SATURDAY NIGHT.

LAST UPDATED ON FEBRUARY 22ND 2018 BY DEE LOFLIN

https://showmetimes.com/Blogpost/v9s6/Flood-Watch-Issued-Through-Weekend

Go to post



More from ShowMe Times:

тор

Flood Watch Issued for Stoddard County Until Thursday Flood Watch Issued for Stoddard County Until Thursday

Stoddard County, Missouri - The National Weather Service in Paducah, Kentucky has issued Flood Watch from 9 p.m. Tuesday, February 20th - 6 a.m. Thursday, February 22nd for Stoddard County, Missouri.

FLOOD WATCH FROM 9PM CST TUE UNTIL 6AM CST THU

...FLOOD WATCH IN EFFECT FROM 9 PM CST THIS EVENING THROUGH LATE WEDNESDAY NIGHT

... THE NATIONAL WEATHER SERVICE IN PADUCAH HAS ISSUED A * FLOOD WATCH FOR ALL OF SOUTHERN ILLINOIS, SOUTHWEST INDIANA, WESTERN KENTUCKY, AND SOUTHEAST MISSOURI.

* FROM 9 PM CST THIS EVENING THROUGH LATE WEDNESDAY NIGHT

* MULTIPLE ROUNDS OF MODERATE TO HEAVY RAINFALL WILL LEAD TO SOME MINOR LOCALIZED FLOODING.

* THE PRIMARY FLOODING CONCERN WILL BE ALONG SMALL STREAMS AND CREEKS THAT FEED INTO ALREADY SWOLLEN RIVERS ACROSS THE REGION. ESPECIALLY IN AREAS THAT RECEIVE MULTIPLE ROUNDS OF MODERATE TO HEAVY RAINFALL.

PRECAUTIONARY/PREPAREDNESS ACTIONS... A FLOOD WATCH MEANS THERE IS A POTENTIAL FOR FLOODING BASED ON CURRENT FORECASTS.

YOU SHOULD MONITOR LATER FORECASTS AND BE ALERT FOR POSSIBLE FLOOD WARNINGS. THOSE LIVING IN AREAS PRONE TO FLOODING SHOULD BE PREPARED TO TAKE ACTION SHOULD FLOODING DEVELOP.

LAST UPDATED ON FEBRUARY 20TH 2018 BY DEE LOFLIN

https://showmetimes.com/Blogpost/v9ri/Flood-Watch-Issued-for-Stoddard-County-Until-Thursday

Go to post



More from ShowMe Times:

тор

Special Weather Statement - Strong Gusty Winds Until 5:30 p.m.

FEBRUARY 20TH 2018 BY DEE LOFLIN

Special Weather Statement - Strong Gusty Winds Until 5:30 p.m.

Stoddard County, Missouri - The National Weather Service in Paducah, Kentucky has issued a Special Weather Statement until 5:30 p.m. for Stoddard County, Missouri.

SPECIAL WEATHER STATEMENT UNTIL 5:30PM CST TUE

...STRONG GUSTY WINDS ARE EXPECTED TO CONTINUE UNTIL SUNSET

... SUSTAINED WINDS THIS AFTERNOON WILL CONTINUE AT 15 TO 25 MPH OUT OF THE SOUTH, WITH GUSTS IN THE 30 TO 40 MPH RANGE, FOR THE REMAINDER OF THE DAYLIGHT HOURS.

ISOLATED GUSTS ABOVE 40 MPH ARE POSSIBLE. WINDS ARE EXPECTED TO DIMINISH THROUGH THE EVENING.


EXPECT THESE STRONG WINDS TO IMPACT AREA TRAVEL AND OUTDOOR WORK, SO BE ADVISED, ESPECIALLY IF DRIVING A HIGH PROFILE VEHICLE. MOBILE HOMES AND CONSTRUCTION SITES WILL FEEL THE IMPACT OF THESE WINDS AND GUSTS. ALSO, THE SOUTHERN ORIENTATION OF THE WIND WILL CREATE ESPECIALLY CHOPPY CONDITIONS FOR NORTH TO SOUTH RUNNING LAKES, LIKE REND AND KENTUCKY LAKES, AS WELL AS

LAKE BARKLEY.

Weather provided by Bagby Wealth Management a sponsor of the ShowMe Times.

LAST UPDATED ON FEBRUARY 20TH 2018 BY DEE LOFLIN

https://showmetimes.com/Blogpost/v9rg/Special-Weather-Statement--Strong-Gusty-Winds-Until-530-pm



More from ShowMe Times:

тор

Special Weather Statement - Strong Winds Until 6:30 p.m.

FEBRUARY 19TH 2018 BY DEE LOFLIN

Special Weather Statement - Strong Winds Until 6:30 p.m.

Stoddard County, Missouri - The National Weather Service in Paducah, Kentucky has issued a Special Weather Statement for Stoddard County, Missouri.

SPECIAL WEATHER STATEMENT UNTIL 6:30PM CST MON

...STRONG GUSTY WINDS ARE EXPECTED TO CONTINUE UNTIL NIGHTFALL

... SUSTAINED WINDS THIS AFTERNOON WILL CONTINUE AT 15 TO 25 MPH OUT OF THE SOUTH, WITH GUSTS IN THE 30 TO 40 MPH RANGE, FOR THE REMAINDER OF THE DAYLIGHT HOURS.

ISOLATED GUSTS ABOVE 40 MPH ARE POSSIBLE, ESPECIALLY WHERE CLOUD COVER THINS OUT.

WINDS ARE EXPECTED TO DIMINISH SOMEWHAT AFTER NIGHTFALL, BUT WILL STILL REMAIN GUSTY. EXPECT THESE STRONG WINDS TO IMPACT AREA TRAVEL AND OUTDOOR WORK, SO BE ADVISED, ESPECIALLY IF DRIVING A HIGH PROFILE VEHICLE.

MOBILE HOMES AND CONSTRUCTION SITES WILL FEEL THE IMPACT OF THESE WINDS AND GUSTS. ALSO ON AREA LAKES, THE SOUTHERN ORIENTATION OF THE WIND WILL CREATE ESPECIALLY CHOPPY CONDITIONS FOR NORTH TO SOUTH RUNNING LAKES, LIKE REND LAKE, BARKLEY AND KENTUCKY LAKES, AS WELL AS OTHER LAKES AND RIVERS.

Weather provided by Bagby Wealth Management, a sponsor of the ShowMe Times.

LAST UPDATED ON FEBRUARY 19TH 2018 BY DEE LOFLIN

https://showmetimes.com/Blogpost/v9r5/Special-Weather-Statement--Strong-Winds-Until-630-pm





More from ShowMe Times:

Special Weather Statement Until 7 p.m. - Strong Gusty Winds

FEBRUARY 15TH 2018 BY DEE LOFLIN

Special Weather Statement Until 7 p.m. - Strong Gusty Winds

Stoddard County, Missouri - The National Weather Service in Paducah, Kentucky has issued a Special Weather Statement for Stoddard County, Missouri.

SPECIAL WEATHER STATEMENT UNTIL 7PM CST THU

...STRONG GUSTY WINDS CONTINUE UNTIL NIGHTFALL

... WINDS WILL AVERAGE 15 TO 30 MPH OUT OF THE SOUTH OR SOUTHWEST, AND GUSTS WILL FOR THE MOST PART, BE IN THE 30 TO 40 MPH RANGE, FOR THE REMAINDER OF THE DAY.

HOWEVER, THERE MAY BE AN ISOLATED EXCEPTION OR TWO, WHERE A GUST COULD BE AS HIGH AS 45 MPH OR MORE.


THIS WILL OCCUR WHERE THE CLOUDS BREAK TO FULL SUNSHINE, AND SHOULD BE AN INSTANTANEOUS OR SHORT LIVED GUST THAT AVERAGES ABOUT 10 MPH HIGHER THAN MOST GUSTS.

THESE STRONG WINDS AND GUSTS WILL CONTINUE INTO EARLY THIS EVENING, BEFORE DIMINISHING OFF THEIR PEAKS WITH THE SETTING SUN. EXPECT THESE STRONG WINDS TO IMPACT AREA TRAVEL AND OUTDOOR WORK, SO BE ADVISED, ESPECIALLY IF DRIVING A HIGH PROFILE VEHICLE. MOBILE HOMES AND CONSTRUCTION SITES WILL FEEL THE IMPACT OF THESE WINDS AND GUSTS. ALSO ON AREA LAKES, THE SOUTHERN ORIENTATION OF THE WIND WILL CREATE ESPECIALLY CHOPPY WAVE HEIGHTS FOR NORTH TO SOUTH RUNNING LAKES, LIKE BARKLEY AND KENTUCKY, AS WELL AS ALL BODIES OF WATER, RIVERS AND LAKES ALIKE.

Weather provided by Bagby Wealth Management, a sponsor of the ShowMe Times.

тор

https://showmetimes.com/Blogpost/v9qh/Special-Weather-Statement-Until-7-pm--Strong-Gusty-Winds



More from ShowMe Times:

